

LION ONE DISCOVERS COPPER PORPHYRY MINERALIZATION AT TUVATU

Drilling intersects multiple zones of extensive copper mineralization up to 210.8 m in length

North Vancouver, B.C., March 4, 2024 - Lion One Metals Limited (TSX-V: LIO) (OTCQX: LOMLF) (ASX: LLO) ("Lion One" or the "Company") is pleased to announce the discovery of copper porphyry-style mineralization in a newly identified mineralized system 1 km northeast of the company's 100% owned Tuvatu Alkaline Gold Project in Fiji.

Porphyry style mineralization was discovered from surface drilling at the Wailoaloa prospect as part of the company's regional exploration program. Bench sampling in the area revealed a wide stockwork area of anomalous copper, gold and tellurium mineralization at surface. An initial drillhole (TUDDH-662) was designed to follow up the surface results. The Lion One geological team identified porphyrystyle mineralization and alteration downhole and three subsequent drillholes were drilled to followup this discovery: TUDDH-669, TUDDH-679, and TUDDH-687. The last of these drillholes, TUDDH-687, intersected three separate zones of anomalous copper mineralization, ranging from over 120 m to over 200 m in downhole length. Copper mineralization is strongly correlated with anomalous gold mineralization downhole. Pervasive propylitic and potassic alteration was observed in TUDDH-687 with the intensity of potassic alteration increasing with depth down the hole. Copper mineralization occurs as chalcopyrite, bornite, and native copper. Mineralization remains open in all directions.

The discovery of copper porphyry mineralization at Tuvatu is an exciting development for the company. The Navilawa Caldera is known to host high-grade alkaline gold mineralization yet it has also been explored historically for copper. A large copper-gold system has long been hypothesized at depth. The drill holes included in this news release represent the first drill holes ever drilled to test for such a porphyry target. To have intersected multiple zones of extended copper mineralization at this stage of the Wailoaloa exploration program is very encouraging and indicates the potential for a much larger system nearby.

Hole ID	From	То	Interval (m)	Cu (%)
TUDDH-662	110.8	274.0	163.2	0.17
TUDDH-687	0.0	210.8	210.8	0.13
TUDDH-687	377.8	525.2	147.4	0.15
TUDDH-687	658.1	785.9	127.8	0.12

Table 1. Highlights of exploration drilling at Wailoaloa. For full results see Table 3 and Table 4 in theAppendix.



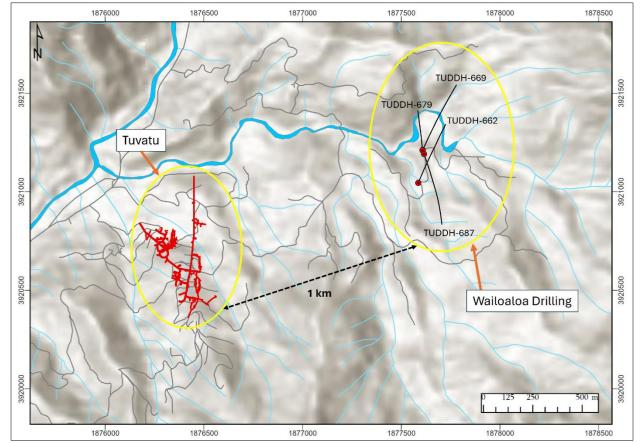


Figure 1. Plan View of Wailoaloa Drillholes in Relation to Tuvatu. The Wailoaloa discovery is approximately 1 km northeast of Tuvatu. Underground development at Tuvatu are shown in red.



#08-2024 | March 4, 2024

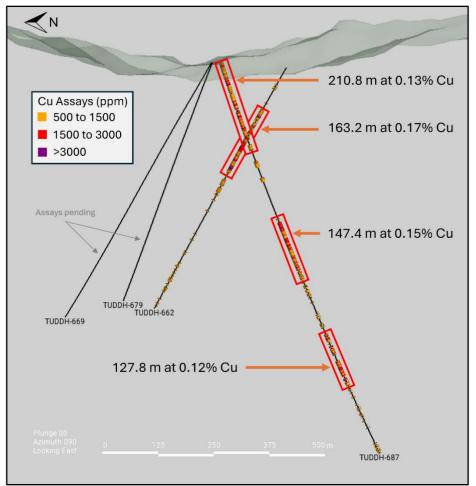


Figure 2. Cross-Section of the Wailoaloa Drillholes, Looking East. Zones of elevated copper mineralization are shown in red boxes. Three zones of anomalous copper mineralization are observed in TUDDH-687, and one in TUDDH-662. TUDDH-662 and TUDDH-687 both terminated in anomalous copper mineralization. Assays are pending for drillholes TUDDH-669 and TUDDH-679.

Geology

Surface sampling in the Wailoaloa area led to the discovery of a widespread zone of weakly to moderately anomalous gold associated with a strong copper anomaly. Mineralization is controlled by a large stockwork system with a minimum proven surface extent of 150 m N-S by 100 m E-W. The stockwork system dips steeply to the south. Numerous copper showings have been identified in a wide halo around the Wailoaloa prospect, including strong malachite staining after chalcopyrite in the historic Qalibua adit 250 m to the northwest of Wailoaloa. This suggests a system of potentially considerable size. Additional copper showings have also been identified throughout the Navilawa Caldera, such as the historic Kingston adit as well as the Matanavatu showings, 1800 m northwest and 1500 m north of Wailoaloa respectively.

TUDDH-662

TUDDH-662 was the first drill hole designed to test the surface copper anomaly at Wailoaloa. The lithology down hole consists dominantly of alternating unsorted to poorly sorted polymictic volcanic breccia with lesser massive monzonite. The volcanic breccia includes alkaline monzonite, porphyry, and re-worked breccia clasts, with gradational zones of finer grain material. It is cross-cut locally by monomictic clast-supported hydrothermal breccias with strongly bleached angular to sub-rounded clasts, as well as monzonite intrusives and late-stage unaltered pyroxene porphyry dykes.



NEWS RELEASE #08-2024 | March 4, 2024

Drill hole TUDDH-662 intersected one major zone of elevated copper mineralization, averaging 0.17% Cu over 163.2 m from 110.8 m to 274.0 m depth with a peak copper value of 1.0%. This zone coincides both with an abundance of secondary cross-cutting stockwork veinlets and with intense bleaching that overprints the background propylitic alteration. Chalcopyrite mineralization occurs within the stockwork veinlets as well as finely disseminated throughout the zone.

TUDDH-687

TUDDH-687 was the fourth and final drillhole drilled at the Wailoaloa prospect before the onset of the wet season in Fiji. It was drilled in a south-southeast direction based on surface structural measurements and oriented drill core measurements from TUDDH-662.

The lithology in TUDDH-687 consists primarily of unsorted to poorly sorted, polymictic, matrixsupported volcanic breccia with an overall clast to matrix ratio of 70:30, with rare intervals of hydrothermal cement up to several meters in width. The volcanic breccia is locally intersected by monzonite dykes and late pyroxene porphyry dykes, similar to TUDDH-662.

Alteration throughout the hole progresses from outer propylitic in the upper part of the hole to potassic in the bottom part of the hole, with patches of intense bleaching. The outer propylitic alteration in the upper part of the hole occurs as widespread patchy to pervasive epidote-chlorite alteration with intervals of intense silica-sericite bleaching. Copper mineralization in this part of the hole occurs as cryptic hairline veinlets of chalcopyrite. This corresponds to the first major zone of copper mineralization in TUDDH-687, with the top 210.8 m of the hole returning a composite grade of 0.13% Cu.

The second major zone of copper mineralization occurs from 377.8 m to 525.2 m downhole and returned a composite grade of 0.15% Cu. This interval corresponds to an increase in alteration from pervasive bleaching (propylitic) to an assemblage of potassic feldspar, magnetite, and possibly tremolite (inner propylitic to potassic and calc-potassic alteration). Here, thin but distinct B-type veins of quartz-bornite and quartz-chalcopyrite-bornite are observed. The presence of blebby disseminated bornite and (rare) patchy native copper is a distinctive feature of TUDDH-687.

The third major zone of copper mineralization, grading 0.12% Cu from 658.1 m to 785.9 m, is dominated by intense texturally-destructive K-feldspar-magnetite alteration with coarse crystalline secondary anhedral "shreddy" biotite. Late, discrete sericite-silica-pyrite veinlets which overprint potassic alteration assemblages throughout the sequence suggest evidence of multiple overprinting alteration events.

Surface Sampling

Lion One Metals completed surface sampling programs in the Wailoaloa area in 2019 and again in 2023 as part of the regional exploration program, consisting primarily of bench sampling along newly excavated access trails. A total of 443 samples are included in this news release (Table 6), focused on the Wailoaloa drill area. Of these samples, 72 (16%) returned copper grades in excess of 2000 ppm, and 141 (32%) returned copper grades in excess of 1000 ppm. Copper grades above 500 ppm are considered anomalous. The Wailoaloa area is therefore strongly anomalous in copper. The surface copper anomaly outlined by the Wailoaloa sampling is 150 m by 100 m in size and may be expanded further with additional sampling.



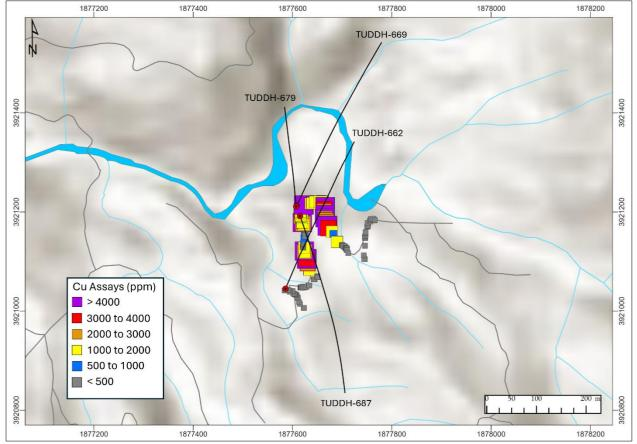


Figure 3. Plan View of Wailoaloa Drillholes in Relation to Surface Sampling Results. Bench sampling in the Wailoaloa area from 2019 to 2023 revealed a strong surface copper anomaly approximately 150 m x 100 m in size.

Table 2. Top 10 Copper Results from Surface Sampling at Wailoaloa. For full results see Table 6 in	n
he Appendix.	

Sample ID	Cu (ppm)	Au (ppm)
TUS010518	7570	0.28
TUS010474	6540	0.30
TUS010475	6070	1.09
TUS010397	5750	0.18
TUS010183	5740	0.08
TUS010488	5280	0.11
TUS010520	5210	0.79
TUS010490	5130	0.09
TUS010207	4860	0.79
TUS010476	4810	0.92



#08-2024 | March 4, 2024




Figure 4. Example Mineralization from Wailoaloa Drillholes. Top left: Coarse bornite veinlet within patch of intense potassic alteration (TUDDH-687, 709.5 m). Top middle: Inner propylitic alteration with silica stockwork veining and coarse blebs of chalcopyrite (TUDDH-687, 732.5 m). Top right: Stringers and blebs of magnetite (TUDDH-687, 739.9 m). Bottom left: Magnetite stringer crosscut by chalcopyrite-bornite veinlet (TUDDH-687, 758 m). Bottom center: Potassium feldspar vein with microcrystalline chalcopyrite within potassically altered host with secondary biotite alteration (TUDDH-687, 745 m). Bottom right: Specks of native copper (circled in red) associated with quartz-epidote vein with yellow sericite selvage (TUDDH-687, 703 m). Width of core is 4.76 cm in each photo.



#08-2024 | March 4, 2024



Figure 5. Example Lithology and Alteration, TUDDH-687. Sharp change in alteration style from intense bleaching to strong potassic alteration at 383.90 m, within polymictic matrix supported breccia. The increase in potassic alteration coincides with a sharp increase in copper mineralization. The composite assay value for the interval shown from 383.9 m to 389.5 m is 0.21% Cu. An isolated clast of re-worked breccia is visible within the greater breccia unit at the top right of the image. Width of core is 4.76 cm in each photo.

Qualified Person (NI43-101)

In accordance with National Instrument 43-101 Standards of Disclosure for Mineral Projects ("NI 43-101"), Alex Nichol, MAIG, VP Geology and Exploration, is the Qualified Person for the Company, and has reviewed, validated, and approved the technical and scientific content of this news release.

Lion One Laboratories / QAQC

Lion One adheres to rigorous QAQC procedures above and beyond basic regulatory guidelines in conducting its drilling, sampling, testing, and analyses. The Company operates its own geochemical assay laboratory and its own fleet of 7 diamond drill rigs using PQ, HQ and NQ sized drill rods.

Diamond drill core samples are logged and split by Lion One personnel on site and delivered to the Lion One Laboratory for preparation and analysis. All samples are pulverized at the Lion One lab to 85% passing through 75 microns and gold analysis is carried out using fire assay with an AA finish. Samples that return grades greater than 0.50 g/t Au are re-assayed three times to get two assays within 10% of each other. Samples that return grades greater than 10.00 g/t Au are re-analyzed by gravimetric method, which is considered more accurate for very high-grade samples.

Duplicates of all samples with grades above 0.5 g/t Au are also delivered to ALS Global Laboratories



#08-2024 | March 4, 2024

in Australia for check assay determinations using the same methods (Au-AA26 and Au-GRA22 where applicable). ALS also analyses 33 pathfinder elements by HF-HNO3-HClO4 acid digestion, HCl leach and ICP-AES (method ME-ICP61). The Lion One lab can test a range of up to 71 elements through Inductively Coupled Plasma Optical Emission Spectrometry (ICP-OES), but currently focuses on a suite of 33 important pathfinder elements with an aqua regia digest and ICP-OES finish.

About Lion One Metals Limited

Lion One Metals is an emerging Canadian gold producer headquartered in North Vancouver BC, with new operations established in late 2023 at its 100% owned Tuvatu Alkaline Gold Project in Fiji. The Tuvatu project comprises the high-grade Tuvatu Alkaline Gold Deposit, the Underground Gold Mine, the Pilot Plant, and the Assay Lab. The Company also has an extensive exploration license covering the entire Navilawa Caldera, which is host to multiple mineralized zones and highly prospective exploration targets.

As disclosed in its "Technical Report and PEA Update for the Tuvatu Gold Project" dated April 29, 2022, the 2018 Tuvatu resource estimate comprises 1,007,000 tonnes indicated at 8.50 g/t Au (274,600 oz. Au) and 1,325,000 tonnes inferred at 9.0 g/t Au (384,000 oz. Au) at a cut-off grade of 3.0 g/t Au. The technical report is available on the Lion One website at <u>www.liononemetals.com</u> and under the Lion One profile on the SEDAR+ website at <u>www.sedarplus.ca</u>.

On behalf of the Board of Directors,

Walter Berukoff, Chairman & CEO

Contact Information Investor inquiries: info@liononemetals.com Phone:1-855-805-1250 (toll free North America) Website: www.liononemetals.com

Neither the TSX-V nor its Regulation Service Provider accepts responsibility or the adequacy or accuracy of this release

This press release may contain statements that may be deemed to be "forward-looking statements" within the meaning of applicable Canadian securities legislation. All statements, other than statements of historical fact, included herein are forward-looking information. Generally, forward-looking information may be identified by the use of forward-looking terminology such as "plans", "expects" or "does not expect", "proposed", "is expected", "budget", "scheduled", "estimates", "forecasts", "intends", "anticipates" or "does not anticipate", or "believes", or variations of such words and phrases, or by the use of words or phrases which state that certain actions, events or results may, could, would, or might occur or be achieved. This forward-looking information reflects Lion One Metals Limited's current beliefs and is based on information currently available to Lion One Metals Limited and on assumptions Lion One Metals Limited believes are reasonable. These assumptions include, but are not limited to, the actual results of exploration projects being equivalent to or better than estimated results in technical reports, assessment reports, and other geological reports or prior exploration results. Forward-looking information is subject to known and unknown risks, uncertainties and other factors that may cause the actual results, level of activity, performance, or achievements of Lion One Metals Limited or its subsidiaries to be materially different from those expressed or implied by such forward-looking information. Such risks and other factors may include, but are not limited to: the stage development of Lion One Metals Limited, general business, economic, competitive, political and social uncertainties; the actual results of current research and development or operational activities; competition; uncertainty as to patent applications and intellectual property rights; product liability and lack of insurance; delay or failure to receive board or regulatory approvals; changes in legislation, including environmental legislation, affecting mining, timing and availability of external financing on acceptable terms; not realizing on the potential benefits of technology; conclusions of economic evaluations; and lack of qualified, skilled labor or loss of key individuals. Although Lion One Metals Limited has attempted to identify important factors that could cause actual results to differ materially from those contained in forward-looking information, there may be other factors that cause results not to be as anticipated, estimated, or intended. Accordingly, readers should not place undue reliance on forward-looking information. Lion One Metals Limited does not undertake to update any forward-looking information, except in accordance with applicable securities laws.



#08-2024 | March 4, 2024

Appendix 1: Composite Drill Results, Collar Information, and Surface Sample Results

 Table 3. Composited results from Wailoaloa exploration drillhole TUDDH-662 (grade >500 ppm Cu)

Hole ID	From	То	Interval (m)	Cu (ppm)
TUDDH-662	44.7	45.3	0.6	559.20
TUDDH-662	49.8	50.1	0.3	853.68
TUDDH-662	51.9	52.2	0.3	511.76
TUDDH-662	55.5	57.3	1.8	553.37
TUDDH-662	93.7	94.3	0.6	1015.72
TUDDH-662	110.8	274.0	163.2	1661.80
TUDDH-662	276.7	277.3	0.6	737.67
TUDDH-662	285.1	285.4	0.3	638.37
TUDDH-662	293.2	309.1	15.9	875.62
TUDDH-662	314.8	377.5	0.9	866.93
TUDDH-662	316.3	327.1	10.8	773.33
TUDDH-662	331.9	332.2	0.3	655.25
TUDDH-662	334.3	335.2	0.9	809.33
TUDDH-662	346.9	348.7	1.8	599.71
TUDDH-662	375.4	377.2	1.8	915.75
TUDDH-662	436.3	436.9	0.6	935.01
TUDDH-662	451.0	451.6	0.6	500.54
TUDDH-662	452.2	452.8	0.6	526.43
TUDDH-662	482.8	483.7	0.9	863.92
TUDDH-662	488.2	489.1	0.9	903.17
TUDDH-662	511.6	512.2	0.6	596.12
TUDDH-662	519.7	522.7	3.0	790.04
TUDDH-662	530.5	530.8	0.3	985.48
TUDDH-662	538.3	538.6	0.3	649.77
TUDDH-662	545.8	546.4	0.6	673.49
TUDDH-662	551.8	553.6	1.8	527.77
TUDDH-662	556.6	557.5	0.9	502.75
TUDDH-662	558.4	559.0	0.6	666.97
TUDDH-662	559.9	560.8	0.9	516.45
TUDDH-662	568.6	569.5	0.9	785.03
TUDDH-662	576.7	577.0	0.3	628.37
TUDDH-662	578.2	580.0	1.8	507.65
TUDDH-662	582.1	582.7	0.6	546.80
TUDDH-662	585.7	589.3	3.6	508.90
TUDDH-662	606.7	607.0	0.3	534.72
TUDDH-662	607.3	607.6	0.3	623.77
TUDDH-662	618.1	618.7	0.6	667.99
TUDDH-662	625.0	625.3	0.3	574.81

 Table 4. Composited results from Wailoaloa exploration drillhole TUDDH-687 (grade >500 ppm Cu)

Hole ID	From	То	Interval (m)	Cu (ppm)
TUDDH-687	0.0	185.9	185.9	1414.63



#08-2024 | March 4, 2024

TUDDH-687	197.3	210.8	13.5	1088.73
TUDDH-687	236.0	251.3	15.3	814.06
TUDDH-687	276.2	285.8	9.6	1065.79
TUDDH-687	374.8	376.0	1.2	577.26
TUDDH-687	377.8	525.2	147.4	1490.30
TUDDH-687	531.8	532.7	0.9	529.58
TUDDH-687	538.4	564.5	26.1	578.91
TUDDH-687	566.6	567.2	0.6	506.67
TUDDH-687	569.6	569.9	0.3	1004.56
TUDDH-687	579.8	581.6	1.8	539.24
TUDDH-687	605.3	622.7	17.4	556.68
TUDDH-687	632.3	632.9	0.6	703.30
TUDDH-687	634.1	639.2	5.1	506.38
TUDDH-687	640.1	640.4	0.3	721.15
TUDDH-687	642.5	643.4	0.9	515.92
TUDDH-687	658.1	682.4	24.3	1197.76
TUDDH-687	687.8	709.7	21.9	1252.12
TUDDH-687	723.8	785.9	62.1	1386.77
TUDDH-687	793.1	798.8	5.7	544.93
TUDDH-687	802.7	803.9	1.2	586.50
TUDDH-687	812.3	815.3	3.0	818.82
TUDDH-687	832.5	833.1	0.6	603.60
TUDDH-687	837.9	838.5	0.6	864.81
TUDDH-687	840.9	845.1	4.2	507.86
TUDDH-687	845.7	846.3	0.6	564.68
TUDDH-687	853.5	863.7	10.2	574.02
TUDDH-687	869.1	871.2	2.1	561.50
TUDDH-687	872.4	873.0	0.6	536.40
TUDDH-687	873.6	874.2	0.6	601.02
TUDDH-687	882.7	883.0	0.3	515.49
TUDDH-687	889.0	891.1	2.1	961.59
TUDDH-687	927.5	928.1	0.6	515.74
TUDDH-687	935.6	949.7	14.1	509.88
TUDDH-687	952.7	953.5	0.8	690.07

Table 5. Collar coordinates for Wailoaloa exploration drillholes reported in this release. Coordinatesare in Fiji map grid.

Hole ID	Easting	Northing	Elevation	Azimuth	Dip	Depth
TUDDH-662	1877586	3921045	314	21.5	-57.4	632.8
TUDDH-669	1877609	3921212	326	25.4	-57.4	683.0
TUDDH-679	1877607	3921211	326	356.2	-69.5	573.1



	TUDDH-687	1877615	3921192	326	159.1	-70.1	953.5	
--	-----------	---------	---------	-----	-------	-------	-------	--

Sample ID	Easting	Northing	Elevation	Cu (ppm)	Au (ppm)
TUS010518	1877671	3921172	335	7570	0.28
TUS010474	1877666	3921211	335	6540	0.30
TUS010475	1877666	3921210	336	6070	1.09
TUS010397	1877620	3921179	324	5750	0.18
TUS010183	1877629	3921106	318	5740	0.08
TUS010488	1877665	3921199	333	5280	0.11
TUS010520	1877670	3921172	335	5210	0.79
TUS010490	1877666	3921194	334	5130	0.09
TUS010207	1877624	3921121	320	4860	0.79
TUS010476	1877666	3921210	336	4810	0.92
TUS010477	1877666	3921210	336	4790	0.48
TUS010441	1877622	3921214	330	4320	0.14
TUS010519	1877670	3921172	335	4290	0.36
TUS010517	1877671	3921173	335	4270	0.24
TUS010439	1877623	3921214	330	4130	0.03
TUS010178	1877629	3921105	318	4090	0.13
TUS010498	1877666	3921188	335	4060	0.19
TUS010522	1877672	3921167	336	3970	0.27
TUS010516	1877670	3921175	336	3930	0.10
TUS010491	1877666	3921194	334	3870	0.07
TUS010497	1877666	3921189	335	3870	0.08
TUS010514	1877670	3921175	336	3740	0.10
TUS010483	1877664	3921204	334	3680	0.04
TUS010479	1877664	3921205	334	3630	0.15
TUS010185	1877628	3921107	318	3530	0.11
TUS010523	1877672	3921167	337	3490	0.23
TUS010208	1877624	3921120	320	3460	0.22
TUS010493	1877666	3921190	334	3400	0.11
TUS010521	1877673	3921168	336	3400	0.17
TUS010495	1877666	3921190	334	3290	0.30
TUS010513	1877670	3921175	336	3100	0.09
TUS010496	1877666	3921189	334	3080	0.12
TUS010494	1877666	3921190	334	3070	0.16
TUS010148	1877631	3921096	318	3070	0.05
TUS010478	1877665	3921206	334	3030	0.16
TUS010306	1877622	3921175	325	2990	0.22
TUS010440	1877623	3921214	330	2950	1.98
TUS010487	1877665	3921199	333	2950	0.07
TUS010158	1877631	3921105	319	2940	0.11



877633 877669 877667 877665 877621 877624 877664	3921109 3921181 3921184 3921199 3921215 3921120	318 335 336 334	2910 2910 2910 2760	0.62 0.10 0.46
877667 877665 877621 877624	3921184 3921199 3921215	336 334	2910	
877665 877621 877624	3921199 3921215	334		0.40
877621 877624	3921215			0.01
877624			2760	0.21
	3971170	330	2740	0.01
877664		320	2710	1.85
	3921201	334	2710	0.22
				0.07
				0.53
				0.11
877631	3921106			0.12
	3921214	329	2590	0.05
877631	3921107	318	2550	0.54
877669	3921181	335	2550	0.06
877669	3921180	336	2550	0.31
877631	3921096	319	2540	0.04
877667	3921184	335	2520	1.78
877629	3921106	318	2420	0.06
877666	3921193	334	2400	0.07
877621	3921214	330	2390	0.06
877667	3921185	335	2350	0.65
877664	3921204	334	2340	0.20
877631	3921096	319	2320	0.07
877667	3921185	335	2320	0.40
877630	3921101	319	2310	0.04
877622	3921176	325	2310	0.38
877666	3921187	336	2270	0.22
877631	3921110	317	2230	0.18
877667	3921184	336	2200	0.20
877664	3921205	334	2180	1.03
877633	3921109	318	2180	0.49
877629	3921105	318	2110	0.10
877621	3921177	324	2100	0.03
877630	3921101	318	2090	0.06
877640	3921218	332	1980	0.06
877632	3921109	318	1950	0.67
877623	3921175	325	1950	0.04
	3921218	331	1940	0.17
	3921179	324	1900	0.04
	3921122	320	1880	0.11
				0.19
				0.11
				1.30
				0.03
				0.08
	877617 877664 877629 877631 877631 877631 877631 877631 877669 877631 877669 877631 877667 877667 877667 877631 877667 877667 877631 877631 877630 877631 877631 877631 877631 877631 877632 877633 877633 877633 877633 877633 877633 877633 877633 877633 877633 877633 877633 877633 877633 877633 877634 877637 877634 877631 877634 877631	87766439212028776293921105877631392110687763139212148776313921107877669392118187766939211808776673921096877667392110687766739211068776673921106877667392110687766739212148776673921185877661392120487763139210968776313921096877633392109687763439210968776353921101877636392110187763739211858776383921101877639392110587763039211058776313921105877632392110587763339211018776343921218877635392117587763643921218877637392117587763839211758776373921175877637392117587763739211758776343921083877635392117587763643921083877637392117587763439210838776163921198	877664 3921202 334 877629 3921105 318 877631 3921106 319 877621 3921214 329 877631 3921107 318 877621 3921107 318 877631 3921107 318 877669 3921181 335 877669 3921180 336 877621 3921096 319 877667 3921184 335 877621 3921096 318 877667 3921185 335 877661 3921204 334 877631 3921096 319 877667 3921185 335 877631 3921096 319 877632 3921101 319 877623 3921101 319 877624 3921176 325 877633 3921101 317 877624 3921105 318 877629 3921105 318 <td>877664 3921202 334 2680 877629 3921105 318 2670 877631 3921214 329 2590 877631 3921107 318 2550 87769 3921181 335 2550 87769 3921180 336 2550 87769 3921180 336 2550 87769 3921180 336 2550 87769 3921180 336 2550 87769 3921180 336 2550 87769 3921180 336 2550 87769 3921193 334 2400 877621 3921214 330 2390 877667 3921185 335 2350 877631 3921096 319 2320 877667 3921185 335 2320 877667 3921187 336 2270 877667 3921187 336 2270 877667 3921101<!--</td--></td>	877664 3921202 334 2680 877629 3921105 318 2670 877631 3921214 329 2590 877631 3921107 318 2550 87769 3921181 335 2550 87769 3921180 336 2550 87769 3921180 336 2550 87769 3921180 336 2550 87769 3921180 336 2550 87769 3921180 336 2550 87769 3921180 336 2550 87769 3921193 334 2400 877621 3921214 330 2390 877667 3921185 335 2350 877631 3921096 319 2320 877667 3921185 335 2320 877667 3921187 336 2270 877667 3921187 336 2270 877667 3921101 </td



TUS010164	1877631	3921109	317	1770	0.46
TUS010423	1877616	3921201	327	1730	0.03
TUS010423	1877618	3921201	325	1700	0.05
TUS010445	1877640	3921219	331	1690	0.41
TUS010485	1877664	3921202	334	1670	0.52
TUS010406	1877620	3921188	326	1620	0.04
TUS010412	1877617	3921193	326	1620	0.04
TUS010166	1877631	3921110	317	1600	0.27
TUS010417	1877616	3921198	326	1600	0.01
TUS010407	1877617	3921191	326	1580	0.06
TUS010304	1877622	3921176	324	1570	0.14
TUS010409	1877617	3921191	326	1560	0.23
TUS010163	1877634	3921110	319	1550	0.04
TUS010429	1877615	3921211	327	1520	0.09
TUS010466	1877660	3921221	335	1510	0.08
TUS010179	1877629	3921105	318	1490	0.08
TUS010414	1877616	3921199	326	1460	0.02
TUS010211	1877625	3921119	320	1440	0.05
TUS010404	1877619	3921188	326	1440	0.04
TUS010299	1877623	3921173	324	1430	0.12
TUS010172	1877631	3921112	317	1420	0.03
TUS010410	1877617	3921194	326	1390	0.06
TUS010420	1877616	3921198	327	1390	0.09
TUS010461	1877655	3921222	334	1370	0.31
TUS010425	1877616	3921200	327	1360	0.02
TUS010416	1877616	3921199	326	1350	0.03
TUS010421	1877615	3921202	326	1350	0.02
TUS010451	1877646	3921220	333	1350	0.02
TUS010526	1877680	3921160	337	1330	0.08
TUS010173	1877631	3921115	318	1290	0.03
TUS010402	1877619	3921189	326	1270	0.06
TUS010169	1877631	3921111	317	1250	0.02
TUS010177	1877630	3921116	318	1230	0.04
TUS010170	1877631	3921111	317	1220	0.03
TUS010503	1877665	3921187	336	1220	0.58
TUS010223	1877623	3921128	322	1220	< 0.01
TUS010424	1877616	3921201	327	1220	0.05
TUS010427	1877615	3921208	327	1210	0.02
TUS010428	1877615	3921207	328	1200	0.01
TUS010176	1877630	3921116	318	1180	0.03
TUS010411 TUS010419 TUS010464 TUS010413 TUS010446	1877617 1877616 1877660 1877615 1877640	3921194 3921198 3921221 3921199 3921218	326 327 335 326 332	1160 1160 1160 1150 1140	0.03 0.10 0.02 0.06 0.01 0.54



TUS010473	1877661	3921221	333	1140	0.17
TUS010448	1877646	3921221	332	1110	0.03
TUS010431	1877615	3921210	327	1100	0.01
TUS010533	1877690	3921139	339	1100	0.02
TUS010433	1877615	3921210	328	1090	0.04
TUS010191	1877626	3921121	322	1070	0.15
TUS010443	1877637	3921217	331	1060	0.04
TUS010171	1877631	3921112	317	1050	0.02
TUS010298	1877623	3921173	324	1030	0.06
TUS010210	1877625	3921119	320	1020	0.26
TUS010462	1877659	3921221	334	1020	0.10
TUS010531	1877690	3921140	339	1010	0.01